

Cricklewood and Dollis Hill Then and Now

Take a look through this slideshow. What do you notice in the photos?

- Are there any buses, cars or motorbikes?
- What do the buildings look like?
- Can you see any street lights?
- What clothes are people wearing?
- Compare the older and the newer photos of the same places. What is the same and what is different?

There is a new image followed by an old image for each place. There is a location reference for each place. For example, if you would like to see where Cricklewood Baptist Church is, <u>visit our Google map</u> and click on the location reference CDH1.

The recent photos are from Google Maps, and the old photos are from our collection. <u>Explore our collection</u> <u>online</u>.

These images are for personal use only as each image has its own individual copyright restrictions.

Please <u>email us</u> for more information or <u>visit our website</u>.



Cricklewood and Dollis Hill Then and Now: list of photographs

| Image 1. Cricklewood Baptist Church, Sneyd Road, 2019 | 4 |
|--|----|
| Image 2. Cricklewood Baptist Church, Sneyd Road, 1960 | 5 |
| Image 3. Cricklewood Library, 2019. | 6 |
| Image 4. Opening of Cricklewood Library, 1929 | 7 |
| Image 5. Wotton Road from corner of Langton Road, 2019 | 8 |
| Image 6. Wotton Road from corner of Langton Road, 1963 | 9 |
| Image 7. 10-20 Mora Road (right to left), 2019. | 10 |
| Image 8. 10-32 Mora Road, 1896-98 | 11 |
| Image 9. 34 Mora Road, 2019. Number 34 is the grey house | 12 |
| Image 10. 34 Mora Road, 1896. Number 34 is at the end on the right | 13 |
| Image 11. 219 Cricklewood Broadway, 2019. | 14 |
| Image 12. 219 Cricklewood Broadway, 1890s | 15 |
| Image 13. Cricklewood Broadway, 2019. | 16 |
| Image 14. Cricklewood Broadway, c. 1900s. | 17 |
| Image 15. Crown Hotel and Pub, 2019. | 18 |
| Image 16. Crown Hotel and Pub, c. 1899-1914. | 19 |



| Image 17. Gladstone Park Primary School, 2019. | 20 |
|--|----|
| Image 18. Gladstone Primary School playground, 1960s | 21 |
| Image 19. Hamilton Road, Dudden Hill, 2019 | 22 |
| Image 20. Hamilton Road, Dudden Hill, 1962 | 23 |
| Image 21. Burnley Road, Dollis Hill, 2019 | 24 |
| Image 22. Burnley Road, Dollis Hill, Christmas 1927 | 25 |
| Image 23. 82 Ellesmere Road, 2019 | 26 |
| Image 23. 82 Ellesmere Road, 1966 | 27 |
| Image 25. Gladstone Park playground, 2012 | 28 |
| Image 26. Gladstone Park playground, c. 1910s | 29 |
| Image 27. Stables Café, Gladstone Park, 2017 | 30 |
| Image 28 Tea Gardens Gladstone Park c 1910s | 31 |



Image 1. Cricklewood Baptist Church, Sneyd Road, 2019.

Location Ref CDH1. Copyright Google 2020. This image is for personal use only.





Image 2. Cricklewood Baptist Church, Sneyd Road, 1960. Location Ref CDH1. BMA Ref 251. This image is for personal use only.





Image 3. Cricklewood Library, 2019.

Location Ref CDH2. Copyright Google 2020. This image is for personal use only.





Image 4. Opening of Cricklewood Library, 1929.

Location Ref CDH2. BMA Ref 644. This image is for personal use only.





Image 5. Wotton Road from corner of Langton Road, 2019.

Location Ref CDH3. Copyright Google 2020. This image is for personal use only.





Image 6. Wotton Road from corner of Langton Road, 1963.

Location Ref CDH3. BMA Ref 6556. This image is for personal use only.





Image 7. 10-20 Mora Road (right to left), 2019.

Location Ref CDH4. Copyright Google 2020. This image is for personal use only.





Image 8. 10-32 Mora Road, 1896-98.

Location Ref CDH4. BMA Ref 1855. This image is for personal use only.

Title of the photo is '10-32 Mora Road', referring to a group of new houses. It is not clear which numbers this photos shows from numbers 10-32.






Image 9. 34 Mora Road, 2019. Number 34 is the grey house.

Location Ref CDH5. Copyright Google 2020. This image is for personal use only.





Image 10. 34 Mora Road, 1896. Number 34 is at the end on the right.

Location Ref CDH5. BMA Ref 1860. This image is for personal use only.





Image 11. 219 Cricklewood Broadway, 2019.

Location Ref CDH6. Copyright Google 2020. This image is for personal use only.





Image 12. 219 Cricklewood Broadway, 1890s.

Location Ref CDH6. BMA Ref 1864. This image is for personal use only.





Image 13. Cricklewood Broadway, 2019.

Location Ref CDH7. Copyright Google 2020. This image is for personal use only.






Image 14. Cricklewood Broadway, c. 1900s.

Location Ref CDH7. BMA Ref 6562. This image is for personal use only.





Image 15. Crown Hotel and Pub, 2019.

Location Ref CDH8. Copyright Google 2020. This image is for personal use only.






Image 16. Crown Hotel and Pub, c. 1899-1914.

Location Ref CDH8. BMA Ref 2368. This image is for personal use only.






Image 17. Gladstone Park Primary School, 2019.

Location Ref CDH9. Copyright Google 2020. This image is for personal use only.





Image 18. Gladstone Primary School playground, 1960s.

Location Ref CDH9. BMA Ref 10356. This image is for personal use only.





Image 19. Hamilton Road, Dudden Hill, 2019.

Location Ref CDH10. Copyright Google 2020. This image is for personal use only.





Image 20. Hamilton Road, Dudden Hill, 1962.

Location Ref CDH10. BMA Ref 113. This image is for personal use only.





Image 21. Burnley Road, Dollis Hill, 2019.

Location Ref CDH11. Copyright Google 2020. This image is for personal use only.






Image 22. Burnley Road, Dollis Hill, Christmas 1927.

Location Ref CDH11. BMA Ref 101. This image is for personal use only.





Image 23. 82 Ellesmere Road, 2019.

Location Ref CDH12. Copyright Google 2020. This image is for personal use only.






Image 23. 82 Ellesmere Road, 1966.

Location Ref CDH12. BMA Ref 7801. This image is for personal use only.





Image 25. Gladstone Park playground, 2012.

Location Ref CDH13. Copyright Brent Council. This image is for personal use only.





Image 26. Gladstone Park playground, c. 1910s.

Location Ref CDH13. BMA Ref 1387. This image is for personal use only.





Image 27. Stables Café, Gladstone Park, 2017.

Location Ref CDH14. Copyright Google 2020. This image is for personal use only.





Image 28. Tea Gardens, Gladstone Park, c. 1910s.

Location Ref CDH14. BMA Ref 1391. This image is for personal use only.

