

#### Wembley and Tokyngton Then and Now

#### Take a look through this slideshow. What do you notice in the photos?

Are there any buses, cars or motorbikes?

What do the buildings look like?

Can you see any street lights?

What clothes are people wearing?

Compare the older and the newer photos of the same places. What is the same and what is different?

There is a new image followed by an old image for each place. There is a location reference for each place. For example, if you would like to see where 435-441 Wembley High Road is, visit our Google map and click on the location reference WT1.

The recent photos are from Google Maps, and the old photos are from our collection. Explore our collection online.

These images are for personal use only as each image has its own individual copyright restrictions. Please email us for more information or visit our website.



## Wembley and Tokyngton: list of photographs

Image 1. 435-441 Wembley High Road, 2019	4
Image 2. F. W. Woolworth, 435-441 Wembley High Road, 1960s.	
Image 3. 513 Wembley High Road, 2019. Site of Harry Howard's ironmongers shop	ε
Image 4. 513 Wembley High Road, 1885. Harry Howard's ironmonger shop	7
Image 5. 8 London Road, 2019. Dee's Beauty. Site of Harry Howard's yard	8
Image 6. 8 London Road, 1920s. Plumbers from Harry Howard and Sons	<u>9</u>
Image 7. Wembley High Road, junction with Lancelot Road, 2019	
Image 8. Wembley High Road, junction with Lancelot Road, c. 1910	11
lmage 9. 506 Wembley High Road, 2019. Barclays Bank	12
Image 10. 506 Wembley High Road, 1900s. London and South Western Bank	13
Image 11. Wembley High Road (St John's Road ahead on right), 2019.	14
Image 12. Wembley High Road, 1920s.	15
Image 13. Lycée International de Londres Winston Churchill, 2017	
Image 14. Wembley Town Hall during the Olympic Games, 1948.	17
Image 15. Bridge Road, 2017.	
Image 16. Bridge Road, 1950s-60s	19
Image 17. Bridge Road from Forty Lane, 2017.	20
Image 18. Bridge Road from Forty Lane, 1950s-60s	21



Image 19. Olympic Way from Bridge Road, 2017	22
Image 20. Olympic Way from Bridge Road, 1950s-60s.	23
Image 21. Wembley Stadium, 2017	24
Image 22. Empire Stadium during the British Empire Exhibition, 1924-25.	25
Image 23. Novotel Hotel, Olympic Way, 2017. On site of the Palace Of Industry.	26
Image 24. The Palace Of Industry, British Empire Exhibition, 1924.	27
Image 25. Wembley Park Drive, 2018	28
Image 26. Wembley Park Drive, 1960s.	29
Image 27. Chalkhill Road and Havenwood, 2018.	30
Image 28. Chalkhill Road and Havenwood, 1960s-70s.	31
Image 29. Chalkhill Road, 2018.	32
Image 30. Chalkhill Road, 1953	33
Image 31. Wembley Triangle, 2019.	34
Image 32. Wembley Triangle, 1963.	35
Image 33. Ealing Road, near Lyon Park Avenue, 2019	36
Image 34. Ealing Road, near Lyon Park Avenue, c. 1900s.	37
Image 35. Ealing Road, 2019	38
Image 36. Ealing Road, 1945-55	39



### Image 1. 435-441 Wembley High Road, 2019. Location Ref WT1. Copyright Google 2020. This image is for personal use only.

Poundland (on the left) is where F. W. Woolworth's shop used to be.





Image 2. F. W. Woolworth, 435-441 Wembley High Road, 1960s. Location Ref WT1. BMA Ref 8823. This image is for personal use only.





Image 3. 513 Wembley High Road, 2019. Site of Harry Howard's ironmongers shop. Location Ref WT2. Copyright Google 2020. This image is for personal use only.





Image 4. 513 Wembley High Road, 1885. Harry Howard's ironmonger shop. Location Ref WT2. BMA Ref 3880. This image is for personal use only.





Image 5. 8 London Road, 2019. Dee's Beauty. Site of Harry Howard's yard. Location Ref WT3. Copyright Google 2020. This image is for personal use only.






Image 6. 8 London Road, 1920s. Plumbers from Harry Howard and Sons. Location Ref WT3. BMA Ref 1179. This image is for personal use only.





Image 7. Wembley High Road, junction with Lancelot Road, 2019. Location Ref WT4. Copyright Google 2020. This image is for personal use only.





Image 8. Wembley High Road, junction with Lancelot Road, c. 1910. Location Ref WT4. BMA Ref 1213. This image is for personal use only.





## Image 9. 506 Wembley High Road, 2019. Barclays Bank. Location Ref WT5. Copyright Google 2020. This image is for personal use only.





Image 10. 506 Wembley High Road, 1900s. London and South Western Bank. Location Ref WT5. BMA Ref 418. This image is for personal use only.





Image 11. Wembley High Road (St John's Road ahead on right), 2019. Location Ref WT6. Copyright Google 2020. This image is for personal use only.





### Image 12. Wembley High Road, 1920s. Location Ref WT6. BMA Ref 6935. This image is for personal use only.





## Image 13. Lycée International de Londres Winston Churchill, 2017. Location Ref WT7. Copyright Google 2020. This image is for personal use only.





# Image 14. Wembley Town Hall during the Olympic Games, 1948. Location Ref WT7. BMA Ref 3826. This image is for personal use only.





#### Image 15. Bridge Road, 2017.

Location Ref WT8. Copyright Google 2020. This image is for personal use only.





### Image 16. Bridge Road, 1950s-60s. Location Ref WT8. BMA Ref 8809. This image is for personal use only.





### Image 17. Bridge Road from Forty Lane, 2017. Location Ref WT9. Copyright Google 2020. This image is for personal use only.





## Image 18. Bridge Road from Forty Lane, 1950s-60s. Location Ref WT9. BMA Ref 8825. This image is for personal use only.





### Image 19. Olympic Way from Bridge Road, 2017. Location Ref WT10. Copyright Google 2020. This image is for personal use only.





Image 20. Olympic Way from Bridge Road, 1950s-60s. Location Ref WT10. BMA Ref 9999. This image is for personal use only.





#### Image 21. Wembley Stadium, 2017.

#### Location Ref WT11. Copyright Google 2020. This image is for personal use only.

Wembley Stadium was rebuilt in 2007.





Image 22. Empire Stadium during the British Empire Exhibition, 1924-25. Location Ref WT11. BMA Ref 10583. This image is for personal use only.






Image 23. Novotel Hotel, Olympic Way, 2017. On site of the Palace Of Industry. Location Ref WT12. Copyright Google 2020. This image is for personal use only.





Image 24. The Palace Of Industry, British Empire Exhibition, 1924. Location Ref WT12. BMA Ref 984. This image is for personal use only.





#### Image 25. Wembley Park Drive, 2018.

Location Ref WT13. Copyright Google 2020. This image is for personal use only.





### Image 26. Wembley Park Drive, 1960s. Location Ref WT13. BMA Ref 1215. This image is for personal use only.





## Image 27. Chalkhill Road and Havenwood, 2018. Location Ref WT14. Copyright Google 2020. This image is for personal use only.






## Image 28. Chalkhill Road and Havenwood, 1960s-70s. Location Ref WT14. BMA Ref 9563. This image is for personal use only.





#### Image 29. Chalkhill Road, 2018.

Location Ref WT15. Copyright Google 2020. This image is for personal use only.






### Image 30. Chalkhill Road, 1953. Location Ref WT15. BMA Ref 4378. This image is for personal use only.





#### Image 31. Wembley Triangle, 2019.

Location Ref WT16. Copyright Google 2020. This image is for personal use only.





### Image 32. Wembley Triangle, 1963. Location Ref WT16. BMA Ref 9538. This image is for personal use only.





## Image 33. Ealing Road, near Lyon Park Avenue, 2019. Location Ref WT17. Copyright Google 2020. This image is for personal use only.





Image 34. Ealing Road, near Lyon Park Avenue, c. 1900s. Location Ref WT17. BMA Ref 10601. This image is for personal use only.





## Image 35. Ealing Road, 2019.

Location Ref WT18. Copyright Google 2020. This image is for personal use only.





## Image 36. Ealing Road, 1945-55. Location Ref WT18. BMA Ref 1674. This image is for personal use only.

