

## Twyford & Park Royal Then and Now

#### Take a look through this slideshow. What do you notice in the photos?

- Are there any buses, cars or motorbikes?
- What do the buildings look like?
- Can you see any street lights?
- What clothes are people wearing?
- Compare the older and the newer photos of the same places. What is the same and what is different?

There is a new image followed by an old image for each place. There is a location reference for each place. For example, if you would like to see John Lewis Delivery Hub (which used to be the Guinness Brewery), visit our Google map and click on the location reference TPR1.

The recent photos are from Google Maps, and the old photos are from our collection. <u>Explore our collection online</u>.

These images are for personal use only as each image has its own individual copyright restrictions.

Please email us for more information or visit our website.



### **Twyford & Park Royal Then and Now: list of photographs**

Image 1. Rainsford Road, 2019. John Lewis Delivery Hub.	4
Image 2. Rainsford Road, 1934. Guinness Brewery.	
Image 3. Rainsford Road, 2019. Ocado.	6
Image 4. Rainsford Road, 1953. Guinness Brewery	7
Image 5. Rainsford Road, 2019.	8
Image 6. Rainsford Road, 1963.	9
Image 7. 28 Abbey Road, 2019. Patisserie Patchi.	10
Image 6. 28 Abbey Road, 1961. Plumes Hotel	11
Image 7. Abbey Road Industrial Estate, 2019.	12
Image 8. Abbey Road Industrial Estate, 1963	
Image 9. Cumberland Avenue, 2019.	14
Image 10. Cumberland Avenue, 1963.	15
Image 11. Central Middlesex (County) Hospital, 2019.	16
Image 12. Willesden Infirmary, 1903-1914.	17
Image 13. Grand Junction Arms pub, Acton Lane, 2019.	18
Image 14. Grand Junction Arms pub, Acton Lane, 1961	19



Image 15. Canal Bridge, Acton Lane, 2018	20	
Image 16. Canal Bridge, Acton Lane, c. 1910	21	
Image 17. McVitie's Factory, Waxlow Road, 2019	22	
Image 18. McVitie's Factory, Waxlow Road, 1910	23	



Image 1. Rainsford Road, 2019. John Lewis Delivery Hub. Location Ref TPR1. Copyright Google 2020. This image is for personal use only.







Image 2. Rainsford Road, 1934. Guinness Brewery. Location Ref TPR1. BMA Ref 609. This image is for personal use only.





### Image 3. Rainsford Road, 2019. Ocado. Location Ref TPR2. Copyright Google 2020. This image is for personal use only.





#### Image 4. Rainsford Road, 1953. Guinness Brewery. Location Ref TPR2. BMA Ref 610. This image is for personal use only.

The Festival of Britain clock (right) toured Britain's seaside resorts each summer in the 1950s, putting on a mechanical show every 15 minutes, featuring amusing animal characters from Guinness advertisements.





### Image 5. Rainsford Road, 2019. Location Ref TPR3. Copyright Google 2020. This image is for personal use only.





### Image 6. Rainsford Road, 1963. Location Ref TPR3. BMA Ref 318. This image is for personal use only.





# Image 7. 28 Abbey Road, 2019. Patisserie Patchi. Location Ref TPR4. Copyright Google 2020. This image is for personal use only.





#### Image 6. 28 Abbey Road, 1961. Plumes Hotel. Location Ref TPR4. BMA Ref 3474. This image is for personal use only.





#### Image 7. Abbey Road Industrial Estate, 2019. Location Ref TPR5. Copyright Google 2020. This image is for personal use only.





#### Image 8. Abbey Road Industrial Estate, 1963. Location Ref TPR5. BMA Ref 3. This image is for personal use only.





Image 9. Cumberland Avenue, 2019. Location Ref TPR6. Copyright Google 2020. This image is for personal use only.





#### Image 10. Cumberland Avenue, 1963. Location Ref TPR6. BMA Ref 6850. This image is for personal use only.





#### Image 11. Central Middlesex (County) Hospital, 2019. Location Ref TPR7. Copyright Google 2020. This image is for personal use only.


There has been a hospital on this site since 1931. The current one opened in 2006.





#### Image 12. Willesden Infirmary, 1903-1914. Location Ref TPR7. BMA Ref 1288. This image is for personal use only.

Willesden Infirmary opened as a hospital for sick and old paupers at the Willesden Workhouse in 1903.





# Image 13. Grand Junction Arms pub, Acton Lane, 2019. Location Ref TPR8. Copyright Google 2020. This image is for personal use only.





# Image 14. Grand Junction Arms pub, Acton Lane, 1961. Location Ref TPR8. BMA Ref 713. This image is for personal use only.

Built beside the Grand Junction canal to serve both working boatmen and people visiting for leisure.





#### Image 15. Canal Bridge, Acton Lane, 2018. Location Ref TPR9. Copyright Google 2020. This image is for personal use only.

Grand Junction Arms pub is on the left and Acton Lane canal bridge is on the right.





#### Image 16. Canal Bridge, Acton Lane, c. 1910. Location Ref TPR9. BMA Ref 1123. This image is for personal use only.





#### Image 17. McVitie's Factory, Waxlow Road, 2019. Location Ref TPR10. Copyright Brent Museum and Archives. For personal use only.





### Image 18. McVitie's Factory, Waxlow Road, 1910. Location Ref TPR10. BMA Ref 589. This image is for personal use only.

