

Kilburn Then and Now

Take a look through this slideshow. What do you notice in the photos?

- Are there any buses, cars or motorbikes?
- What do the buildings look like?
- Can you see any street lights?
- What clothes are people wearing?
- Compare the older and the newer photos of the same places. What is the same and what is different?

There is a new image followed by an old image for each place. There is a location reference for each place. For example, if you would like to see Kilburn High Road, <u>visit our Google map</u> and click on the location reference KL1.

The recent photos are from Google Maps, and the old photos are from our collection. <u>Explore our collection online</u>.

These images are for personal use only as each image has its own individual copyright restrictions.

Please email us for more information or visit our website.



Kilburn Then and Now: list of photographs

Image 1. Kilburn High Road, 2019	4
Image 2. Kilburn High Road, 1910	5
Image 3. Brondesbury Station, 2017	6
Image 4. Brondesbury Station, 1900-14	7
Image 5. Ruach City Church, Kilburn High Road, 2019	8
Image 6. Gaumont State Cinema, 1970	9
Image 7. Willesden Lane and Kilburn High Road, 2015	10
Image 8. Willesden Lane (then Mapes Lane) and Kilburn High Road, 1866	11
Image 9. The Old Bell pub, 2019	12
Image 10. The Bell pub, 1890-1906	13
Image 11. Kilburn High Road (corner of Kilburn Priory), 2019	14
Image 12. Kilburn High Road (corner of Kilburn Priory), 1900s	15
Image 13. Dunbar House, 2017	16
Image 14. Dunbar House, 1960s	17
Image 15. 32 Salusbury Road, Queens Park, 2017. Esquire Dry Cleaners	18
Image 16. 32 Salusbury Road, Queens Park, 1900-14. William's boot repairers	19



Image 17. Salusbury Road, 2017. Police station on the left	20
Image 18. Salusbury Road, 1890-1910.	21
Image 19. Kilburn Library, 2017.	22
Image 20. Public Library, Salusbury Road (now Kilburn Library), 1900-14	23
Image 21. Salusbury Primary School, 2015	24
Image 22. Salusbury Road School, 1900-14	25
Image 23. Junction of Salusbury Road and Winchester Avenue, 2019	26
Image 24. Junction of Salusbury Road and Winchester Avenue, 1987	27
Image 25. Bandstand in Queen's Park, 2016	28
Image 26. Bandstand in Queen's Park, 1900s.	29



Image 1. Kilburn High Road, 2019. Location Ref KL1. Copyright Google 2020. This image is for personal use only.





Image 2. Kilburn High Road, 1910. Location Ref KL1. BMA Ref 211. This image is for personal use only.





Image 3. Brondesbury Station, 2017. Location Ref KL2. Copyright Google 2020. This image is for personal use only.





Image 4. Brondesbury Station, 1900-14. Location Ref KL2. BMA Ref 1604. This image is for personal use only.





Image 5. Ruach City Church, Kilburn High Road, 2019. Location Ref KL3. Copyright Google 2020. This image is for personal use only.





Image 6. Gaumont State Cinema, 1970. Location Ref KL3. BMA Ref 427. This image is for personal use only.





Image 7. Willesden Lane and Kilburn High Road, 2015. Location Ref KL4. Copyright Google 2020. This image is for personal use only.






Image 8. Willesden Lane (then Mapes Lane) and Kilburn High Road, 1866. Location Ref KL4. BMA Ref 7350. This image is for personal use only.





Image 9. The Old Bell pub, 2019.

Location Ref KL5. Copyright Google 2020. This image is for personal use only.





Image 10. The Bell pub, 1890-1906. Location Ref KL5. BMA Ref 2027. This image is for personal use only.

The 'leg of mutton' sleeves on the woman's dress suggest this drawing is from 1890-1906, when this fashion was fashionable.





Image 11. Kilburn High Road (corner of Kilburn Priory), 2019. Location Ref KL6. Copyright Google 2020. This image is for personal use only.





Image 12. Kilburn High Road (corner of Kilburn Priory), 1900s. Location Ref KL6. BMA Ref 2068. This image is for personal use only.

Building with conservatory possibly housing a florist (flower shop) or restaurant.





Image 13. Dunbar House, 2017. Location Ref KL7. Copyright Google 2020. This image is for personal use only.





Image 14. Dunbar House, 1960s. Location Ref KL7. BMA Ref 10138. This image is for personal use only.





Image 15. 32 Salusbury Road, Queens Park, 2017. Esquire Dry Cleaners. Location Ref KL8. Copyright Google 2020. This image is for personal use only.

Esquire Dry Cleaners is where William's Boot Repairers was.





Image 16. 32 Salusbury Road, Queens Park, 1900-14. William's boot repairers. Location Ref KL8. BMA Ref 623. This image is for personal use only.





Image 17. Salusbury Road, 2017. Police station on the left. Location Ref KL9. Copyright Google 2020. This image is for personal use only.






Image 18. Salusbury Road, 1890-1910. Location Ref KL9. BMA Ref 355. This image is for personal use only.





Image 19. Kilburn Library, 2017.

Location Ref KL10. Copyright Google 2020. This image is for personal use only.





Image 20. Public Library, Salusbury Road (now Kilburn Library), 1900-14. Location Ref KL10. BMA Ref 1605. This image is for personal use only.





Image 21. Salusbury Primary School, 2015. Location Ref KL11. Copyright Google 2020. This image is for personal use only.





Image 22. Salusbury Road School, 1900-14. Location Ref KL11. BMA Ref 1595. This image is for personal use only.





Image 23. Junction of Salusbury Road and Winchester Avenue, 2019. Location Ref KL12. Copyright Google 2020. This image is for personal use only.





Image 24. Junction of Salusbury Road and Winchester Avenue, 1987. Location Ref KL12. BMA Ref 349. This image is for personal use only.





Image 25. Bandstand in Queen's Park, 2016. Location Ref KL13. Copyright Google. This image is for personal use only.






Image 26. Bandstand in Queen's Park, 1900s. Location Ref KL13. BMA Ref 1628. This image is for personal use only.

