

#### Harlesden Then and Now

#### Take a look through this slideshow. What do you notice in the photos?

- Are there any buses, cars or motorbikes?
- What do the buildings look like?
- Can you see any street lights?
- What clothes are people wearing?
- Compare the older and the newer photos of the same places. What is the same and what is different?

**There is a new image followed by an old image for each place.** There is a location reference for each place. For example, if you would like to see St Joseph's School, <u>visit our Google map</u> and click on the location reference HR1.

The recent photos are from Google Maps, and the old photos are from our collection. <u>Explore our collection online</u>.

These images are for personal use only as each image has its own individual copyright restrictions.

Please email us for more information or visit our website.



#### Harlesden Then and Now: list of photographs


Image 1. St Joseph's Catholic Primary School, Leopold Road, 2019.	4
Image 2. Leopold Road Board School, Leopold Road, 1900	5
Image 3. Harlesden Police Station, Craven Park, 2019.	6
Image 4. Police Station, Craven Park, c. 1910	7
Image 5. Harlesden Library Plus, 2019.	8
Image 6. Harlesden Library, 1960s.	9
Image 7. High Street Harlesden, 2014. Harlesden Methodist Church on left	10
Image 8. High Street Harlesden, 1900-14. Wesleyan Methodist Chapel on left	11
Image 9. High Street, Harlesden, 2019	12
Image 10. High Street, Harlesden, c. 1908.	13
Image 11. Harlesden Park Parade, High Street Harlesden, 2019.	14
Image 12. Harlesden Park Parade, High Street Harlesden, 1960s	15
Image 13. The Royal Oak pub, 2019	16
Image 14. The Royal Oak pub, 1963.	17
Image 15. 124 High Street Harlesden, 2019. Iftin Shopping Centre	18



Image 16. 124 High Street Harlesden, 1961. The Elm Tree pub	19
Image 17. Royal Mail Sorting Office, 32-44 Station Road, 2012	20
Image 18. Royal Mail Sorting Office, 32-44 Station Road, 1910	21
Image 19. 161-163 High Street Harlesden, 2019. Harlesden House	22
Image 20. 161-163 High Street Harlesden, 1910. Willesden Hippodrome	23
Image 21. Ancona Road, 2019	24
Image 22. Ancona Road, 1918	25
Image 23. Entrance to Roundwood Park, Harlesden Road, 2019	26
Image 24. Entrance to Roundwood Park, Harlesden Road, 1900-1905.	27



Image 1. St Joseph's Catholic Primary School, Leopold Road, 2019. Location Ref HR1. Copyright Google 2020. This image is for personal use only.





## Image 2. Leopold Road Board School, Leopold Road, 1900. Location Ref HR1. BMA Ref 1284. This image is for personal use only.






Image 3. Harlesden Police Station, Craven Park, 2019. Location Ref HR2. Copyright Google 2020. This image is for personal use only.





#### Image 4. Police Station, Craven Park, c. 1910. Location Ref HR2. BMA Ref 1317. This image is for personal use only.





#### Image 5. Harlesden Library Plus, 2019. Location Ref HR3. Copyright Google 2020. This image is for personal use only.





#### Image 6. Harlesden Library, 1960s. Location Ref HR3. BMA Ref 643. This image is for personal use only.





Image 7. High Street Harlesden, 2014. Harlesden Methodist Church on left. Location Ref HR4. Copyright Google 2020. This image is for personal use only.






Image 8. High Street Harlesden, 1900-14. Wesleyan Methodist Chapel on left. Location Ref HR4. BMA Ref 137. This image is for personal use only.





#### Image 9. High Street, Harlesden, 2019. Location Ref HR5. Copyright Google 2020. This image is for personal use only.

Harlesden Jubilee Clock moved to this position in 2015. See its previous position on the next page.





#### Image 10. High Street, Harlesden, c. 1908. Location Ref HR5. BMA Ref 6639. This image is for personal use only.

Harlesden Jubilee Clock was unveiled in 1888 to celebrate Queen Victoria's first 50 years rule from 1837-1887.





Image 11. Harlesden Park Parade, High Street Harlesden, 2019. Location Ref HR6. Copyright Google 2020. This image is for personal use only.





Image 12. Harlesden Park Parade, High Street Harlesden, 1960s. Location Ref HR6. BMA Ref 128. This image is for personal use only.





#### Image 13. The Royal Oak pub, 2019.

Location Ref HR7. Copyright Google 2020. This image is for personal use only.





### Image 14. The Royal Oak pub, 1963. Location Ref HR7. BMA Ref 133. This image is for personal use only.





Image 15. 124 High Street Harlesden, 2019. Iftin Shopping Centre. Location Ref HR8. Copyright Google 2020. This image is for personal use only.






Image 16. 124 High Street Harlesden, 1961. The Elm Tree pub. Location Ref HR8. BMA Ref 131. This image is for personal use only.





Image 17. Royal Mail Sorting Office, 32-44 Station Road, 2012. Location Ref HR9. Copyright Google 2020. This image is for personal use only.






# Image 18. Royal Mail Sorting Office, 32-44 Station Road, 1910. Location Ref HR9. BMA Ref 1042. This image is for personal use only.





Image 19. 161-163 High Street Harlesden, 2019. Harlesden House. Location Ref HR10. Copyright Google 2020. This image is for personal use only.





### Image 20. 161-163 High Street Harlesden, 1910. Willesden Hippodrome. Location Ref 10. BMA Ref 1149. This image is for personal use only.

Opened in 1907 as a theatre and music hall. Bombs destroyed the building in 1940 during World War II.





#### Image 21. Ancona Road, 2019.

Location Ref HR11. Copyright Google 2020. This image is for personal use only.





#### Image 22. Ancona Road, 1918. Location Ref HR11. BMA Ref 1056. This image is for personal use only.





# Image 23. Entrance to Roundwood Park, Harlesden Road, 2019. Location Ref HR12. Copyright Google 2020. This image is for personal use only.





Image 24. Entrance to Roundwood Park, Harlesden Road, 1900-1905. Location Ref HR12. BMA Ref 1303. This image is for personal use only.

